Connect More

Connect, protect, and derive more value from the assets that matter.



Partner with the Global Leaders in IoT Asset Tracking

Build a smarter IoT asset tracking solution with our comprehensive portfolio of GPS asset tracking, sensor monitoring, and advanced telematics devices.

Whether you're reselling our hardware or deploying for your own business, we offer a broad selection of connectivity, location, and power options to meet your requirements.

Our unique advantage is the flexibility of our devices and software, allowing for building block customization and application diversity across a wide range of use cases and industries.











3 1 + Devices Designed and Manufactured

1,000+
Global Channel Partners

130+
Countries Connected

1,500+
Platform Integrations

The Digital Matter Difference

QUALITYMatters

'Good Enough' is Not Enough For Your Critical Assets

Details matter. Our entire process is underpinned by a relentless attention to detail to consistently deliver solutions of the highest-possible quality and reliability.

POWER Matters

The Power to Do More with 'Deploy Once' Battery Life

Through smarter design and better engineering we're now able to achieve 'deploy once' battery life, significantly reducing operating costs and enabling deployments at scale.

FLEXIBILITYMatters

Demand More From Your Devices

Easily configure your devices with full control over a rich set of device parameters. Send data to any end platform with multiple integration options.

SECURITY Matters

Authenticated and Encrypted Everywhere

We implement comprehensive security protocols on our hardware and software to protect the integrity and confidentiality of your data.

Any Asset, Anywhere

Connect More with Multiple Location, Power, and Connectivity Solutions



Indoor/Outdoor Location



Wired and Battery-Powered



GPS, Wi-Fi MAC Address Scanning, Cell Tower Positioning



IoT Data Loggers for Remote Sensor Monitoring



Bluetooth® Gateways with Third-Party Tag and Sensor Integrations



Cellular 4G/5G LTE-M (Cat-M1)/NB-IoT with Network Roaming




Cellular 4G LTE
Cat 1bis with 2G
Fallback for Global
Roaming



LoRaWAN® 868, 902-928 MHz



Iridium and IoT Satellite





The Power to Do More

We are pioneers in battery-powered IoT asset tracking, continuously setting the bar for innovation, battery life, and performance.

With over 25 years of 'lessons learned,' today we design and manufacture the longest-life battery-powered asset tracking hardware in the world for businesses that demand more from their devices.

- Indoor/Outdoor Location
- Movement Detection
- Theft Recovery
- Bluetooth® Gateways
- Onboard Geofencing
- Impact and Tip Detection
- Rotation Counting
- Run Hour Monitoring
- And More!



Yabby Family

Smallest form factor.
Collar housing
available for securing
devices to animals.

85 x 63 x 24 mm

(3.35 x 2.48 x 0.94 in)

Barra Family

Lowest cost with a thin form factor. Magnetic activation and tamper detection.

149 x 51 x 21 mm

 $(5.9 \times 2.0 \times 0.8 \text{ in})$

Oyster Family

Our most popular device family. Perfect balance between size and battery life.

108 x 86 x 31 mm (4.25 x 3.39 x 1.22 in)

Remora Family

For use cases where extremely long battery life and/or aggressive (second-by-second) tracking performance is required. Magnetic tamper detection.

224 x 91 x 41 mm (8.82 x 3.58 x 1.61 in)

Manta Family

Newest device family, featuring a slim, compact form factor. First to integrate 'Fusion' location technology. Magnetic tamper detection.

154 x 66 x 21 mm (6.1 x 2.6 x 0.83 in)

Battery-Powered

Hourly Location Updates

Cellular 4G/5G LTE-M (Cat-M1)/NB-3





1.5 years



3.5 years





10 years

| IoT | |
|-----|--|
| | |

| | Barra GPS | Yabby3 GPS | Oyster3 GPS | Oyster3 Bluetooth GPS | Remora3 Bluetooth GPS |
|-----------------------------------|---|---|---|---|---|
| Connectivity | LTE-M and NB-IoT |
| Environment | Outdoor | Outdoor | Outdoor | Outdoor | Outdoor |
| Location Technologies | GNSS Cell Tower Location |
| Bluetooth® Gateway | - | - | - | Yes | Yes |
| Housing Size | 149 x 51 x 21 mm (5.9 x 2.0 x 0.8 in) | 85 x 63 x 24 mm (3.35 x 2.48 x 0.94") | 108 x 86 x 31 mm (4.25 x 3.39 x 1.22") | 108 x 86 x 31 mm (4.25 x 3.39 x 1.22") | 224 x 91 x 41 mm (8.82 x 3.58 x 1.61") |
| Magnet | Magnetic Activation and Tamper Detection | - | - | - | Magnetic Tamper Detection |
| IP Rating | IP68 Rugged Waterproof |
| Accelerometer | Movement, Impact, Rotation, and Tip Detection |
| Batteries | 2 x AA Lithium | 3 x AAA Lithium | 3 x AA Lithium or LTC | 3 x AA Lithium | 2 x D LTC |
| Battery Life Estimates* | | | | | |
| Once Daily Location Updates | 8 years | 10 years | 10 years | 10 years | 20 years |
| Movement-Based Location Updates** | 3 years | 2 years | 6 years | 6 years | 10 years |
| | | | | | |

2 years

3.5 years

^{*}Battery life estimates are influenced by several factors including temperature, installation and orientation of the device, battery selection, the frequency of location updates, network coverage, sensor integrations, peripherals, accelerometer settings, and more. Battery life calculators are available at support.digitalmatter.com.

^{**}Movement-based estimates are based on 2 hours of movement, occurring 5 days a week, with default tracking parameters (location updates every 3 minutes and uploads every 30 minutes). Devices can be configured to provide more frequent location updates when the asset is in motion which will impact battery life.

Indoor/Outdoor Asset Management on One Device

Track and manage your assets as they move across environments with Edge Devices.

Multi-Technology Location Tracking

Performing where GPS-only devices fail, Digital Matter Edge devices support multiple location technologies (GNSS Scanning, Wi-Fi MAC Address Scanning, and Cell Tower location), to enable seamless Indoor-to-Outdoor asset tracking and management on one device.

Location 'Scanning' with Cloud-Based Solving

Unlike most GNSS asset tracking devices in the market today that conduct location calculations on-device, Edge devices employ a unique approach by offloading the location processing workload to the cloud to significantly reduce power consumption and extend battery life.



Indoor/Outdoor Battery-Powered

Cellular 4G/5G LTE-M (Cat-M1)/NB-IoT











| | Barra Core | Barra Edge | Yabby Edge | Oyster Edge Bluetooth | Manta Fusion |
|-----------------------------------|---|--|--|---|---|
| Connectivity | NB-IoT Only | LTE-M and NB-IoT | LTE-M and NB-IoT | LTE-M and NB-IoT | LTE-M and NB-IoT |
| Environment | Indoor/Outdoor | Indoor/Outdoor | Indoor/Outdoor | Indoor/Outdoor | Indoor/Outdoor |
| Location Technologies | Wi-Fi Scanning Cell Tower Location | GNSS Scanning Wi-Fi Scanning Cell Tower Location | GNSS Scanning Wi-Fi Scanning Cell Tower Location | GNSS Scanning Wi-Fi Scanning Cell Tower Location Bluetooth Beaconing | True GNSS Wi-Fi Scanning Cell Tower Location |
| Cloud-Based Location Solving | Yes | Yes | Yes | Yes | Yes |
| Bluetooth® Gateway | - | - | - | Yes | Yes |
| Housing Size | 149 x 51 x 21 mm (5.9 x 2.0 x 0.8 in) | 149 x 51 x 21 mm (5.9 x 2.0 x 0.8 in) | 85 x 63 x 24 mm (3.35 x 2.48 x 0.94") | 108 x 86 x 31 mm (4.25 x 3.39 x 1.22") | 154 x 66 x 21 mm (6.1 x 2.6 x 0.83") |
| Magnet | Magnetic Activation and Tamper Detection | Magnetic Activation and Tamper Detection | - | - | Magnetic Activation and Tamper Detection |
| IP Rating | IP68 Rugged Waterproof | IP68 Rugged Waterproof | IP68 Rugged Waterproof | IP68 Rugged Waterproof | IP68 Rugged Waterproof |
| Accelerometer | Movement and Impact Detection | Movement, Impact, Rotation, and Tip Detection | Movement, Impact, Rotation, and Tip Detection | Movement, Impact, Rotation, and Tip Detection | Movement, Impact, Rotation, and Tip Detection |
| Batteries | 2 x AA Lithium | 2 x AA Lithium | 3 x AAA Lithium | 3 x AA Lithium | 3 x AA Lithium |
| Battery Life Estimates* | | | | | |
| Once Daily Location Updates | 10 years | 10 years | 10 years | 10 years | 10 years |
| Movement-Based Location Updates** | 4.5 years | 5 years | 3 years | 7 years | 5 years |

^{*}Battery life estimates are influenced by several factors including temperature, installation and orientation of the device, battery selection, the frequency of location updates, network coverage, sensor integrations, peripherals, accelerometer settings, and more. Battery life calculators are available at support.digitalmatter.com.

^{**}Movement-based estimates are based on 2 hours of movement, occurring 5 days a week, with default tracking parameters (location updates every 3 minutes and uploads every 30 minutes). Devices can be configured to provide more frequent location updates when the asset is in motion which will impact battery life.

LoRaWAN®

868, 902-928 MHz









| | Yabby Edge LoRaWAN | Yabby3 GPS LoRaWAN | Oyster3 GPS LoRaWAN | G62 GPS LoRaWAN |
|-----------------------------------|---------------------------------|--|--|--|
| Frequencies | 868 or 902-928 MHz versions | All 868, 902-928 MHz regions supported in single SKU | All 868, 902-928 MHz regions supported in single SKU | All 868, 902-928 MHz regions supported in single SKU |
| Power | Battery-Powered | Battery-Powered | Battery-Powered | Wired with Internal Backup Battery |
| Environment | Indoor/Outdoor | Outdoor | Outdoor | Outdoor |
| Location Technologies | GNSS Scanning Wi-Fi Scanning | Full GNSS | Full GNSS | Full GNSS |
| Cloud-Based Location Solving | Yes | - | - | - |
| IP Rating | IP68 Rugged Waterproof | IP68 Rugged Waterproof | IP68 Rugged Waterproof | IP68 Rugged Waterproof |
| Accelerometer | Movement Detection | Movement Detection | Movement Detection | Movement Detection |
| Batteries | 2 x AAA Lithium | 3 x AAA Lithium | 3 x AA Lithium or Lithium Thionyl Chloride (LTC) | - |
| Battery Life Estimates* | | | | |
| Once Daily Location Updates | 12 years | 7 years | 10 years | - |
| Movement-Based Location Updates** | 1 year | 7 months | 2.5 years | - |
| Hourly Location Updates | 3 years | 7 months | 2 years | - |
| Inputs / Outputs | - | - | - | 1 x Analog Input, 3 x Digital Inputs, 1 x Switched Ground Digital Output, 1 x Ignition Digital Input |

^{*}Battery life estimates are influenced by several factors including temperature, installation and orientation of the device, battery selection, the frequency of location updates, network coverage, sensor integrations, peripherals, accelerometer settings, and more. Battery life calculators are available at support.digitalmatter.com.

^{**}Movement-based estimates are based on 2 hours of movement, occurring 5 days a week, with default tracking parameters (location updates every 3 minutes and uploads every 30 minutes). Devices can be configured to provide more frequent location updates when the asset is in motion which will impact battery life.

Connect on Almost Any Cellular Network with Global Devices

For enterprises seeking asset visibility across different networks and borders where LTE-M or NB-IoT is not available, 4G LTE Cat 1bis with 2G fallback emerges as a comprehensive global connectivity solution.

Track Anywhere


Our global devices enable seamless global asset tracking and management across most of the world's cellular networks.

Deploy in Regions Without LTE-M or NB-IoT

While these networks offer specific advantages in IoT asset tracking, including longer battery life, improved range and penetration, and better performance, global coverage is limited in some regions.

2G Migration Plan

Deploy today on 2G with a migration path to 4G as networks sunset.



Global Battery-Powered

4G LTE Cat 1bis with 2G Fallback Connect Almost Anywhere





Oyster3 Global GPS

Remora3 Bluetooth Global GPS

| Connectivity | 4G LTE Cat 1bis and 2G fallback | 4G LTE Cat 1bis and 2G fallback |
|-----------------------------------|---|---|
| Location Technologies | GNSS Cell Tower Location | GNSS Cell Tower Location |
| Bluetooth® Gateway | - | Yes |
| Housing Size | 108 x 86 x 31 mm (4.25 x 3.39 x 1.22") | 224 x 91 x 41 mm (8.82 x 3.58 x 1.61") |
| Magnet | - | Magnetic Tamper Detection |
| IP Rating | IP68 Rugged Waterproof | IP68 Rugged Waterproof |
| Accelerometer | Movement, Impact, Rotation, and Tip Detection | Movement, Impact, Rotation, and Tip Detection |
| Batteries | 3 x AA Lithium | 2 x D LTC |
| Battery Life Estimates* | | |
| Once Daily Location Updates | 8 years | 10 years |
| Movement-Based Location Updates** | 2.5 years | 9 years |
| Hourly Location Updates | 1.5 years | 7 years |

^{*}Battery life estimates are influenced by several factors including temperature, installation and orientation of the device, battery selection, the frequency of location updates, network coverage, sensor integrations, peripherals, accelerometer settings, and more. Battery life calculators are available at support.digitalmatter.com.

^{**}Movement-based estimates are based on 2 hours of movement, occurring 5 days a week, with default tracking parameters (location updates every 3 minutes and uploads every 30 minutes). Devices can be configured to provide more frequent location updates when the asset is in motion which will impact battery life.

Feature-Rich Fleet Management Solutions

Track the equipment and vehicles that drive your business with our range of GPS tracking solutions for powered assets.

From plug-and-play devices that fit existing OBD ports to advanced wired options, build a comprehensive fleet and driver management solution.

- Real-Time Location Tracking and History
- Theft Prevention and Recovery
- Accident Detection
- Driver ID and Behavior
- Driver Fatigue
- Speed Reporting
- Immobilization
- In-Geofence Behavior



OBDII & Wired

Cellular 2G and 4G/5G LTE-M (Cat-M1)/NB-IoT









| Bolt2 | Dart3 Bluetooth® | G70 Bluetooth® | G150 Global |
|-------|------------------|----------------|-------------|
| | | | |

| Connectivity | LTE-M and NB-IoT | 2G*, LTE-M and NB-IoT, or 4G LTE Cat 1bis and 2G fallback | 2G* or LTE-M and NB-IoT versions | 4G LTE Cat 1bis and 2G fallback (Global) |
|--------------------------------|------------------|--|-------------------------------------|---|
| Location Technologies | GNSS | GNSS | GNSS | GNSS |
| Installation | OBDII | Wired / Optional OBDII or cigarette lighter power harness | Wired | Wired |
| IP Rating | _ | _ | IP68 Rugged Waterproof | IP68 Rugged Waterproof |
| Real-Time Tracking | Yes | Yes | Yes | Yes |
| Bluetooth® Gateway | - | Yes* | Yes* | Yes |
| Backup Battery | Yes | Yes | Yes | Yes |
| Ignition Digital Input | - | 1 | 1 | 1 |
| Digital Inputs | - | 3 | 3 | 4 |
| Analog Inputs | - | 1 | 1 | 1 |
| Switched Ground Digital Output | - | 1 | 1 | 2 |
| Switched Power Out | - | Yes | - | Yes |
| RS-232 Interface | - | - | - | Yes |
| Driver ID | - | Yes | Yes | Yes |
| Driver Behavior | Yes | Yes | Yes | Yes |
| Run Hour Monitoring / Odometer | Yes | Yes | Yes | Yes |
| Remote Immobilization | - | Yes | Yes | Yes |

^{*2}G versions of these devices do not support Bluetooth Low Energy.

Hawk IoT Data Logger & Sensor Monitoring Hub

The Hawk is a robust plug-and-play IoT data logger and sensor hub designed to support an extensive range of sensor integrations, including: Bluetooth®, SDI-12, I²C, 1-Wire, iButton, 4-20mA, RS-485, RS-232, Analog Inputs, Digital Inputs, Pulse Counting, Digital Outputs, Switched Power, and more.



Choose Your Sensor

The Hawk architecture caters for plug-and-play I/O Cards that define the 9 inputs/outputs, offering limitless options for interfacing to sensors.



Choose Your Housing

Select from our ultra-rugged housing options or build your own.



Choose Your Power

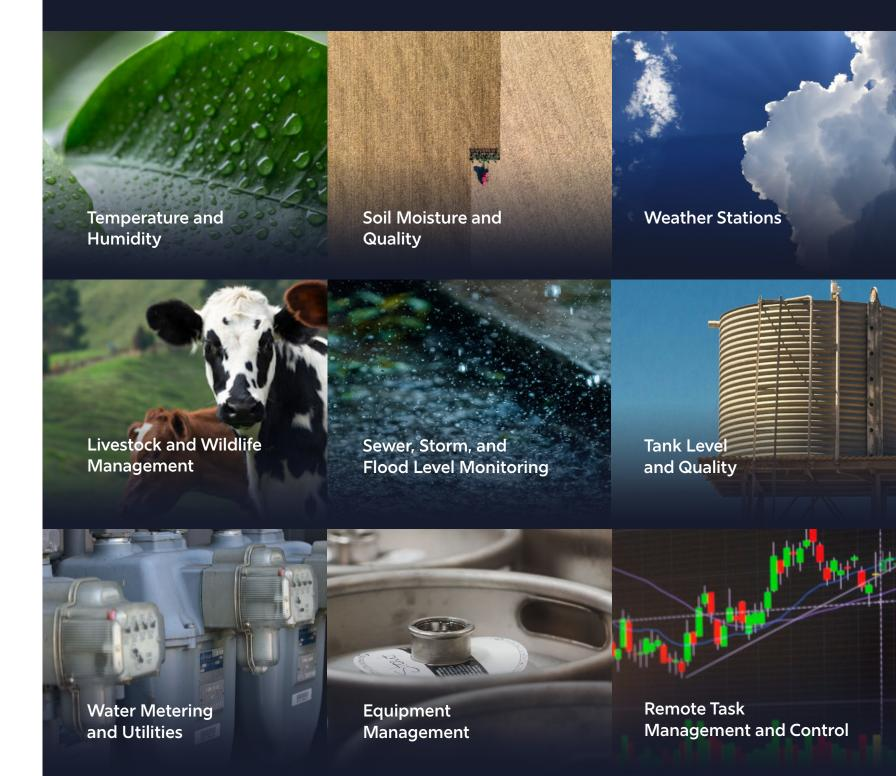
Power the Hawk with a large internal rechargeable LiPo battery, external power including solar, or 2 x D Cell LTC or Alkaline batteries.



Choose Your Endpoint

Securely send data to your end platform via TCP Direct or HTTPS Webhook.

Enabling Hundreds of Remote Sensor Monitoring Applications



IoT Data Logger and Sensor Hub

Cellular LTE-M (Cat-M1)/NB-IoT IoT Satellite Planned

| lug-and-Play I/O Cards |
|------------------------|

| | Hawk Pro | Hawk Lite | |
|---------------------------------|---|---|--|
| Key Differentiators | Connect any sensor within cellular coverage. Power options for any use case. | Connect any sensor within cellular coverage. Lower cost, lower power. | |
| Connectivity | LTE-M and | NB-IoT | |
| Architecture | Flexible I/O Card Architecture caters for plug-in cards that define the 9 inputs/outputs | | |
| Multiple Power Options | Large internal rechargeable 3500mAh LiPo battery External power including solar 2 x D Cell LTC batteries | - 2 x D Cell Alkaline batteries - Ideal for low-power applications | |
| Input Voltage Range | 6-28V | 2-5.5V | |
| Rugged Housing Options | - Hawk LiPo - Hawk D Cell with or without GORE Vent | - Hawk D Cell with or without GORE Vent | |
| Onboard Digital Input | 1 x Digital Input with configurable pull up/pull down O-40V DC input range Can be used for pulse counting | | |
| Onboard Output Power | Flexible onboard output power to power your sensors | | |
| Onboard Task Management | Powerful onboard task management allows you to schedule tasks or run tasks based on sensor thresholds and events | | |
| Onboard LiPo Battery Charger | Onboard LiPo battery charger with selectable charge rate | No charging circuitry | |
| Onboard Accelerometer | Yes | | |
| Onboard GPS | Nordic nRF9160 internal GPS | | |
| | | | |

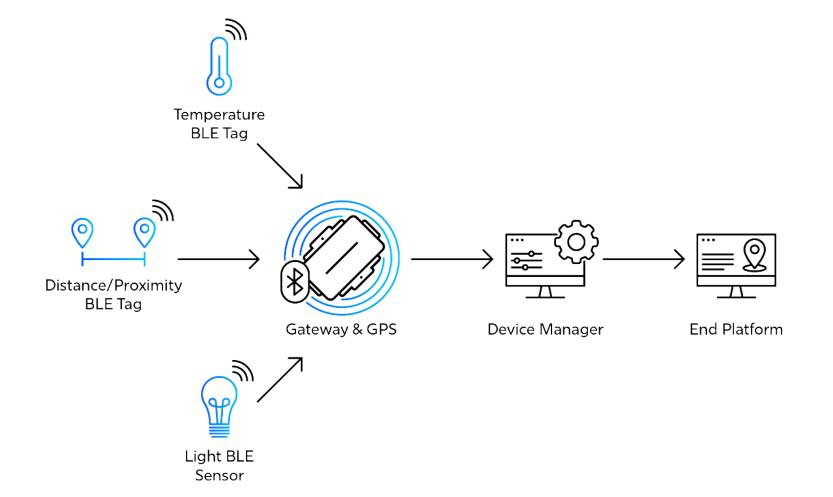
| Integrate Any Sensor with Plug-and-Play I/O Cards | | |
|---|--|--|
| Agtech1 | 1 x Digital Input, 1 x Switched Ground, I ² C, SDI- 12, 3.3V Switched Power Out, 5V or 12V Switched Sensor Power, 1-Wire® or iButton®, 4-20mA | |
| Agtech2 | 4 x Analog Inputs (O-30V Range), 1 x Switched Ground, SDI-12, 3.3V Switched Power Out, 5V or 12V Switched Sensor Power, 1-Wire® | |
| Bluetooth+ | 1 x Analog Input, 1 x Digital Input, 1 x Switched Ground, 3.3V Switched Power Out, 5V or 12V Switched Sensor Power, SDI-12, I ² C, 4-20mA, Bluetooth Module | |
| Digital | 2 x Analog Inputs, 5 x Digital Inputs, 1 x Switched Ground, 5V or 12V Switched Sensor Power | |
| RS-1 | 1 x Analog Input (O-30V Range), 1 Digital Input, 1 x Switched Ground, RS485 (Modbus), 3.3V Switched Power Out, 5V or 12V Switched Sensor Power, 1-Wire®, 1 x 4-20mA input | |
| Serial (RS-232 and TTL) | 1 x Analog Input, 2 x Digital Inputs, 1 x Switched Ground, 5V or 12V Switched Sensor Power, RS232 RX and TX, TTL RX and TX | |
| 4-20mA Card | 4 x 4-20mA Inputs (+ and -), 5V or 12V Switched Sensor Power | |

Hawk PCB, I/O Cards, and Housing Sold Separately. Custom card development available subject to MOQ.

Enhance Your Solution with Bluetooth® Low Energy (BLE)

Our range of Bluetooth gateway devices combine the accuracy of GPS location tracking and Bluetooth Low Energy to enable asset visibility, condition monitoring, exception reporting, and more.

Integrate with any third-party BLE tag, sensor, or beacon to capture and report on the data that matters to your business.





Inventory, Cargo, and Asset Management

Bluetooth Location tracking tags can be used to manage stock, inventory, pallets, tools, small pieces of equipment, and more.



Condition Monitoring and Cold Chain

Install Bluetooth sensors in temperature and/or humiditysensitive trucks, freezers, or packages to maintain safety and compliance.



Exception Reporting

Receive alerts when, and at what locations, high-value assets or dangerous goods are mishandled during transit with impact, vibration, or high G-force detection.



Door Open/Close Monitoring

Integrate with a variety of Bluetooth tags such as magnets or light sensors to enable door open/close monitoring for tamper detection, reporting, and/or compliance.



Enhanced Fleet Management

Leverage Bluetooth sensors for driver ID, fuel monitoring, axle load, tire pressure, and temperature to achieve a robust and wire-free fleet management solution.



White-Label Asset Tracking Software

Telematics Guru is our white-label-ready GPS asset tracking platform developed for reselling partners.

It works seamlessly with all Digital Matter hardware, allowing you to focus on your brand's sales and marketing without worrying about technical development.



Proven & Deployment-Ready Tried, tested, and ready for immediate use.



Enterprise-Level SecuritySecure and scale your solution.



White-Label Ready

Take to market under your own brand.



Regional Support

Resolve queries quickly with expert technical support.

One Platform, Every Asset.

Asset Management

Location TrackingQuickly locate your assets

Robust ReportingVital reports for analysis

Asset Utilization
Understand how your assets
are being used

Trip History

View historical trip data

Actionable Alerts
Set notifications for exceptional events

Condition Monitoring
Report on temperature,
humidity, and more

Recovery Mode

One-touch real-time tracking

Geofencing

Create digital boundaries to understand asset movement

Custom Map Overlays
Integrate custom maps

Fleet Management

Driver ID

Collect, manage, and sync Driver ID details

Preventative Maintenance

Reduce asset downtime with maintenance alerts

Maintenance & Checklists

Create pre-start checks, proof of delivery and maintenance

Driver Behavior

Monitor fatigue, speeding, acceleration, braking and more

Immobilization

Safely and remotely disable assets

Expense Reporting

Mark trips as business vs. private for logbooking

Incident Detection

Receive alerts if asset is involved in an accident

Deliveries & Dispatches

Enable simple job or delivery dispatching

Device Manager

Device Manager is our cloud-based **Device Management Platform** that provides visibility and control over your Digital Matter devices and ensures that they continue to perform at their best for longer.



Customize for Your Use Case

Take control of over 200 device settings to fine-tune performance for your use case.



Monitor and Troubleshoot Quickly

Minimize downtime and improve end-customer satisfaction.



Keep Devices Up-to-Date Remotely

Update device settings, firmware, and security enhancements over-the-air.



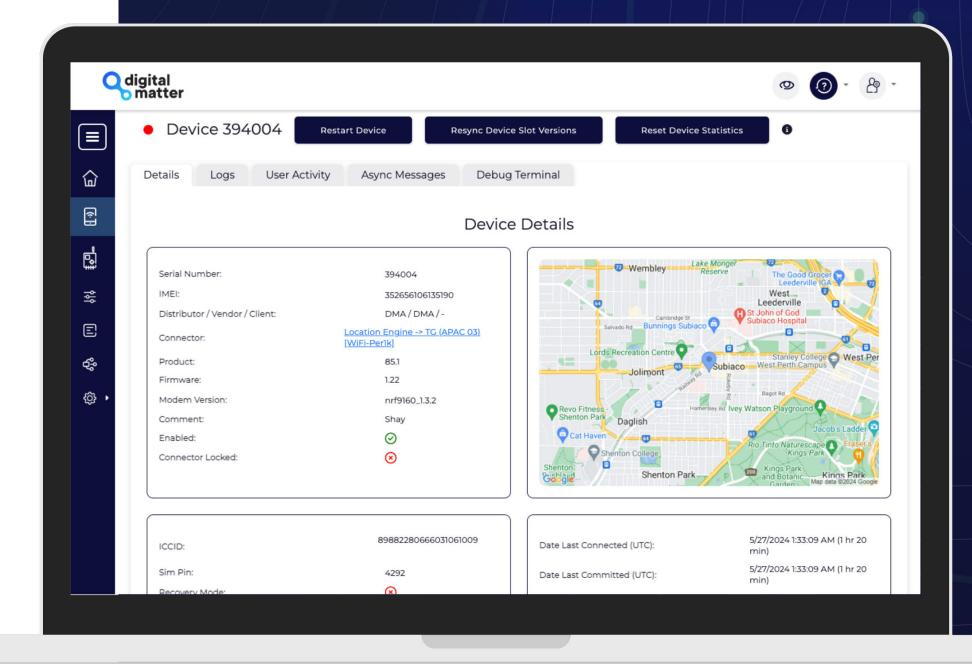
Maximize Performance

Utilize advanced functionality such as GNSS Aiding Data to improve device performance.



Secure Your Solution and Scale

AES-256 Encryption and Authentication keeps data secure.





Fine-Tune Device Performance for Your Use Case

Digital Matter devices are highly configurable via Device Manager. Take control over a robust range of settings to fine-tune performance for your specific use case.

Streamline your operations by templating parameters to apply settings in bulk and remotely push updates, ensuring your hardware continuously adapts to the evolving needs of your deployments.



Tracking Behaviors

Update Rate, Tracking Mode, Movement Detection, Accelerometer Settings, Scheduled Uploads, Inactivity



Fleet Management

Accident Logging, Driver ID, Harsh Driving, Driver Fatigue, Idle Monitoring, Speeding, Immobilization, Geofence Behavior



Bluetooth®

Universal Tag Integration, Bluetooth Scanning Frequency and Upload Behavior, Update on Sensor Values or Events



Location and Accuracy

Accuracy Requirements and Filtering, GPS Timeout Behavior, Location Technology Types



Condition Monitoring

Impact Detection, Tip Detection, Rotation Counting, Run Hour Monitoring



Inputs/Outputs and Peripherals

Analog, Digital, I/O Thresholds and Alerts, Upload Behavior, Task Management, Peripheral Integrations, Peripheral Control



Recovery and Tampering

Live Tracking and Logging Intervals, After-Hours Movement, Tamper Alerts



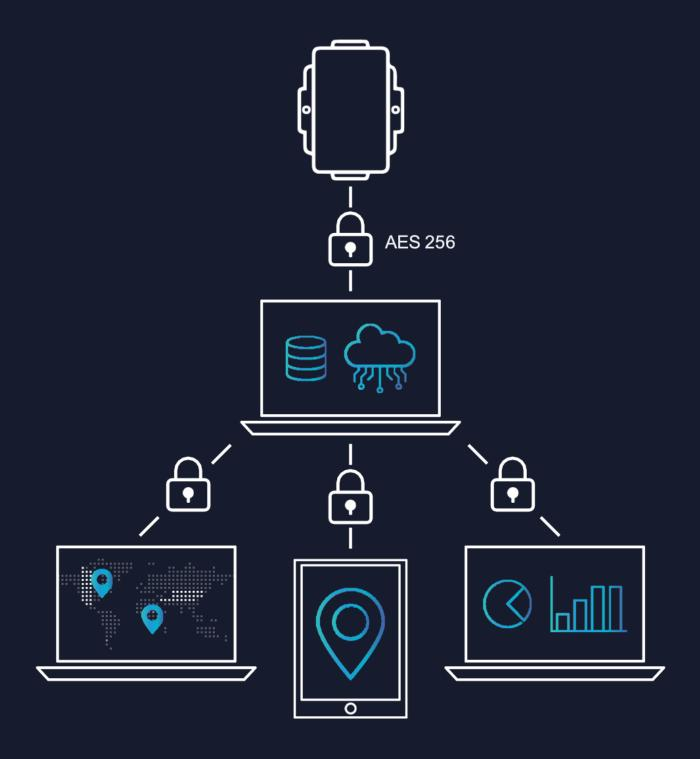
Network Settings

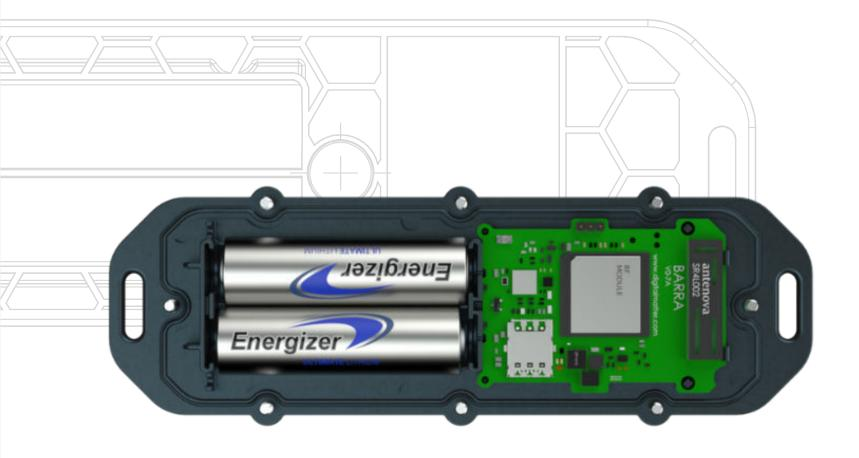
APN Settings, Network Settings and Preferences, Band Selection or Masking, Network Registration Timeouts

Send Data Anywhere with Integration and API Control

Securely send device data to your end platform through HTTPS or TCP, including to multiple endpoints simultaneously.

Perform various functions through a comprehensive API to automate device control, provisioning, and performance monitoring.





Build Your Next IoT Product With Us

Accelerate time to market by adapting our current range of devices to fit niche applications with custom firmware, housing, and sensor integrations. Or, work with us to develop a fully custom solution.

- Validated Reference Designs
- Design for Manufacturing at Scale
- Design for Certification
- Design for Durability
- Housing Design and Development
- Firmware Development
- Sensor and Peripheral Integrations
- And more!

Connect More

About Digital Matter

Digital Matter is a leading global developer and supplier of IoT asset tracking, sensor monitoring, and advanced telematics solutions.

Engineered to outperform, we offer a versatile range of 'deploy once' hardware with the largest portfolio of battery-powered IoT asset tracking devices across a range of connectivity technologies.

Connect with us at digitalmatter.com/contact

